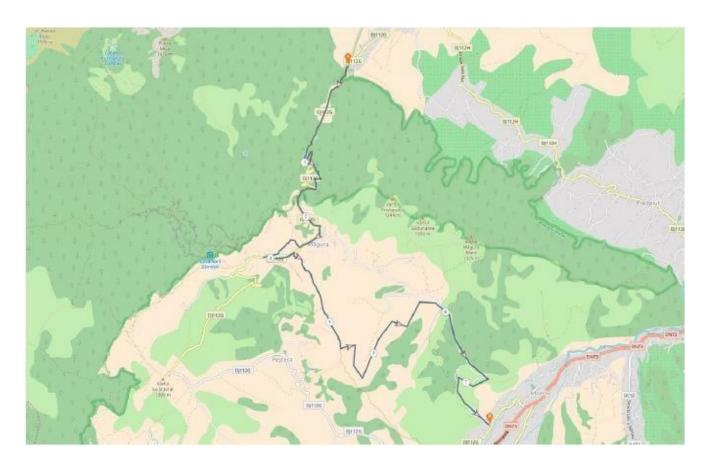


WALKING MAPS

Transylvania Walking Holiday

Piatra Craiului Mountains and Brasov



• Route: Leisurely

• Walking distance: 8.5 km

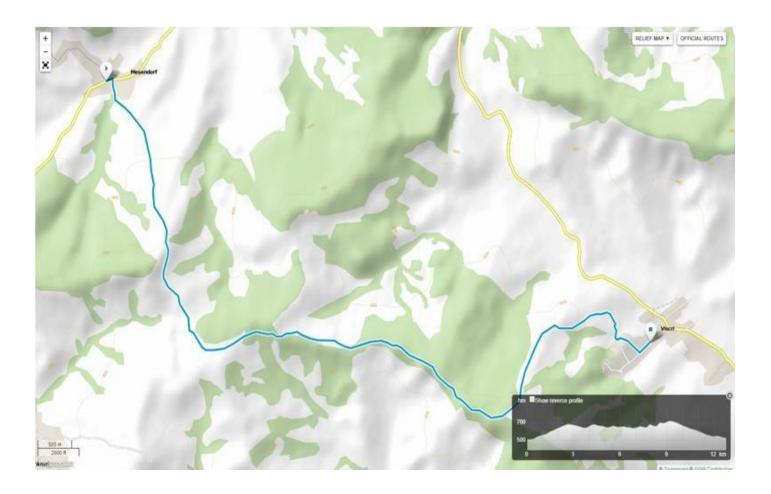
• Incline: 335 m

• Decline: 385 m

Duration: 4 hours



Viscri and Mesendorf



• Route: Leisurely

• Walking distance: 13 km

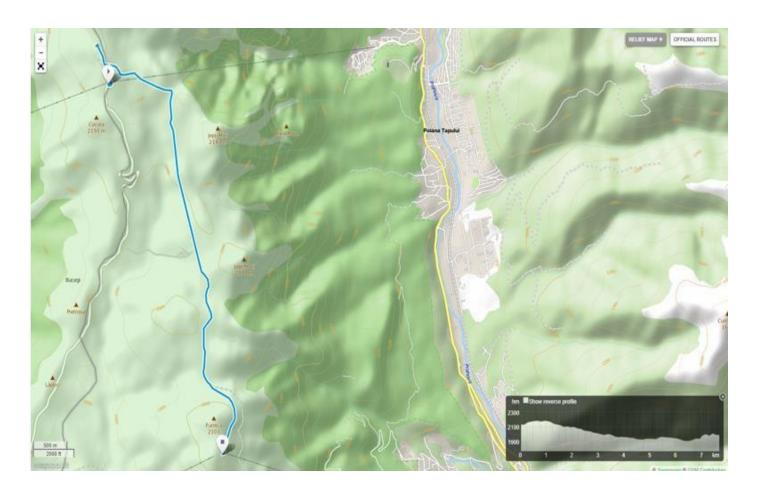
• Incline: 250m

• Decline: 240m

• Duration: 3.5 hours



Bucegi Mountains



• Route: Leisurely

• Walking distance: 7.6 km

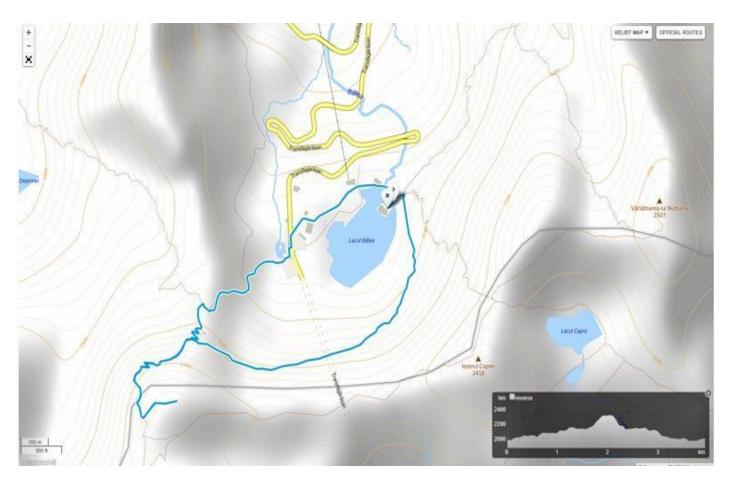
• Incline: 160 m

• Decline: 320 m

• Duration: 2.5 hours



Fagaras Mountains



• Route: Leisurely

• Walking distance 4.6 km

• Incline: 350 m

• Decline: 350 m

• Duration: 3 hours



Piatra Mare Mountains



• Route: Leisurely

• Walking distance: 8.5 km

Incline: 550m

• Decline: 550 m

Duration: 3 hours

^{*}All the above routes may be altered locally by our expert guides if any unexpected weather conditions are encountered. These decisions are always made with the best intention for the group's wellbeing.